Les Department

COUNCIL BILL No.

112597

The Cit

AN ORDINANCE relating to land use and zoning, adding a Chapter 23.70, Station Area Interim Overlay District, to the Seattle Municipal Code, establishing interim regulations to prohibit uses incompatible with transit-oriented development and revising parking standards within approximately one-quarter mile of proposed Sound Transit light rail stations.

Monorabie President.

Your Committee on

to which was referred the within Coun report that we have considered the se

(*)

COMPTROLLER FILE No.

Introduced MAR 1 1999	BY DRAGO
Referred MAR 1 899	TO FOLL SOUNCE.
Referred:	To:
Referred	To:
Reported:	Second Reading
Third Reading	Signed: 3 - 3 - 47 - 7
Presented to Mayor	Approved: MAR 3 1999 Published:
Returned to City Clerk. MAR 3 1999 Vetoed by Mayor	Veto Published:
Passed over Velo	Veto Sustained

SMEAD 48 YSP 17703



rea Interim prohibit s within

The City of Seattle--Legislative Department

Date Reported

			HEFORI OF COMMITTEE
acie r	Tesice/I	l.	
ommi	lee on		
			Council Bill No. the same and respectfully recommed that the same:
3	11	Eu	Cross Tooks
			No. Mclver
			Except mc RC
		* <u> </u>	
			Committee Chair

ORDINANCE 119394

- AN ORDINANCE relating to land use and zoning, adding a Chapter 23.70, Station Area Interim Overlay District, to the Seattle Municipal Code, establishing interim regulations to prohibit uses incompatible with transit-oriented development and revising parking standards within approximately one-quarter mile of proposed Sound Transit light rail stations.
- WHEREAS, RCW 81.104 directs municipalities to regulate land uses in a manner which supports high capacity transportation systems; and
- WHEREAS, in November 1996, the voters of the three-county Sound Transit district approved *Sound Move*, the ten-year regional transit system plan, which includes a 23-mile new electric light rail line connecting SeaTac, Tukwila, and Seattle; and
- WHEREAS, Sound Transit is proceeding to implement the *Sound Move* plan, including the light rail component; and
- WHEREAS, in April 1998, the City of Seattle and Sound Transit executed a Memorandum of Agreement for Intergovernmental Cooperation for the Central Light Rail Transit Project (the MOA), as authorized by Ordinance 118927; and
- WHEREAS, under the terms of the MOA, the City is conducting station area planning for light rail station areas in Seattle; and
- WHEREAS, the City Council adopted Resolution 29867 in December 1998, establishing goals and strategies to promote transit-oriented development in light rail station areas; and
- WHEREAS, the City has given guidance to Sound Transit as to preferred light rail routes and station locations, and desired patterns for development around light rail stations, in previous legislation, including Resolution 29904 adopted on February 22, 1999; and
- WHEREAS, on February 25, 1999, the Sound Transit Board of Directors identified the Locally Preferred Alternative (LPA) light rail alignment and station locations; and
- WHEREAS, the City Council and Mayor want to ensure that station area planning proceeds in a rational and orderly manner for the stations identified in the LPA, and to avoid, to the extent possible, applicants acquiring vested rights to establish uses that are not compatible with the City's goals and strategies for station area planning; NOW THEREFORE,

1 2 3 5 7 8 9 10 11 12 13 14 15 16 17 18

19

20

21

22

BE IT ORDAINED BY THE CITY OF SEATTLE AS FOLLOWS:

Section 1. The City Council hereby makes the following legislative findings of fact and declarations:

- RCW 81.104 directs the City to regulate land uses in a manner which supports high
 capacity transportation. Accordingly, the City has adopted general goals and strategies to
 achieve transit-oriented development near proposed light rail stations. The Sound Transit
 Board identified a locally preferred alternative for rail system alignment and station location
 on February 25, 1999.
- 2. The City has also begun a specific, station area planning process to encourage transitoriented development. Development of detailed station area plans may include proposals to change the City's zoning to achieve transit-oriented development. The City has adopted a work plan for these measures.
- 3. If development occurs or is vested before station area plans and permanent zoning changes are completed, the purposes of RCW 81.104 and the City's station area plans may be thwarted. Accordingly it is necessary for the City to temporarily foreclose the vesting of rights to development which may be inconsistent with transit-oriented development.
- 4. The City has legal authority to establish interim measures pursuant to the authority granted by Article 11, Section 11 of the Washington Constitution, the Growth Management Act, RCW 36.70A.390, and Matson v. Clark County, 79 Wn. App. 641 (1995).
- Section 2. A new Chapter 23.70, Station Area Interim Overlay District, is hereby added to the Seattle Municipal Code, Title 23, to read as follows:

1 Chapter 23.70 Station Area Interim Overlay District 23.70.002 2 **Purpose and Intent** The intent of this Chapter is to regulate land uses in a manner which supports transit-oriented 3 development. 5 23.70.004 Station Area Interim Overlay District Established There is hereby established pursuant to Chapter 23.59 of the Seattle Municipal Code, the 6 7 Station Area Interim Overlay District, as depicted on Exhibit 1A-J. 23.70.006 8 **Application of Regulations** 9 All land located within the Station Area Interim Overlay District is subject to the regulations of 10 the underlying zone unless specifically modified by the provisions of this Chapter. In the event 11 of a conflict between the provisions of the Station Area Interim Overlay District and the 12 underlying zone, the provisions of this Chapter prevail, except that where a conflict exists 13 between the provisions of this Chapter and Chapter 23.69, Major Institution Overlay District, 14 the provisions of Chapter 23.69 prevail. 23.70.008 15 **Use Restrictions** 16 For property zoned Commercial (NC1, NC2, NC3, C1, C2) and located within the Station 17 Area Interim Overlay District, the following uses are prohibited: Principal Use Parking 18 В. **Drive-in Businesses** 19 20 Vehicle Repair (major or minor) **Towing Services** 21 D. 22 Heavy Commercial Services

1	F. Sales, Service and Rental of Commercial Equipment and Construction Materials
2	G. Sale of Heating Fuel
3	H. Mini-warehouse
4	I. Warehouse
5	J. Outdoor Storage
6	K. Sales and Rental of Motorized Vehicles
7	23.70.010 Location of and Access to Parking
8	For all uses located in Commercial 1 or Commercial 2 (C1, C2) zones within the Station Area
9	Interim Overlay District, the location of and access to parking shall be as required in
10	Neighborhood Commercial Zones, as provided in Section 23.47.032 (A), (B) and (D).
11	
12	Section 3. Pursuant to SMC 25.05.880, the City Council finds that an exemption under
13	SEPA for this action is necessary to prevent development that is inconsistent with the City's
14	goals and strategies for transit-oriented development and growth management strategy. SEPA
15	review of any permanent regulations proposed for replacement of the existing zoning will be
16	conducted.
17	
18	Section 4. Based on the preamble to this ordinance and the findings of fact and
19	declarations in Section 1, the City Council finds that the provisions of SMC Section 23.76.062
20	should be waived for the adoption of this ordinance.
21	

Section 5. This Ordinance expires March 1, 2000. This ordinance shall take effect and be in force thirty (30) days from and Section 6. after its approval by the Mayor, but if not approved and returned by the Mayor within ten (10) days after presentation, it shall take effect as provided by Municipal Code Section 1.04.020. PASSED by the City Council the 3rd day of March, 1999, and signed by me in open session in authentication of its passage this 3rd day of March ... of the City Council Approved by me this 3 day of Much Filed by me this 30 day of (Seal)

23.70.004 Exhibit 1A Henderson Station

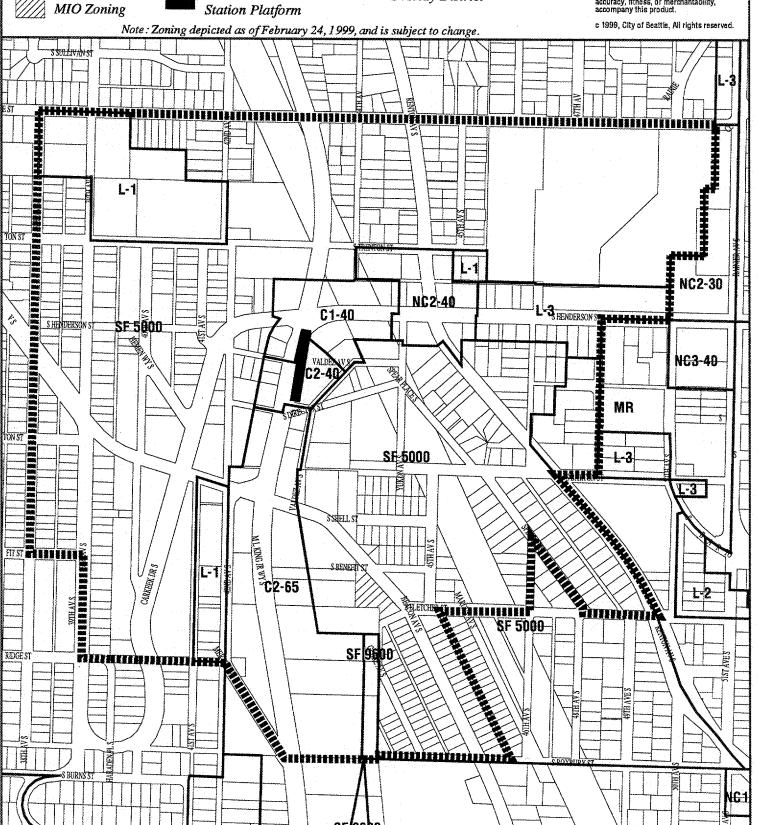


Scale: 1" = 505'

Zoning Boundary P1/P2 P1 or P2 Overlay

IIIII Station Area Interim Overlay District

Prepared by City of Seattle, DCLU, February 25, 1999



23.70.004 Exhibit 1B Othello Station

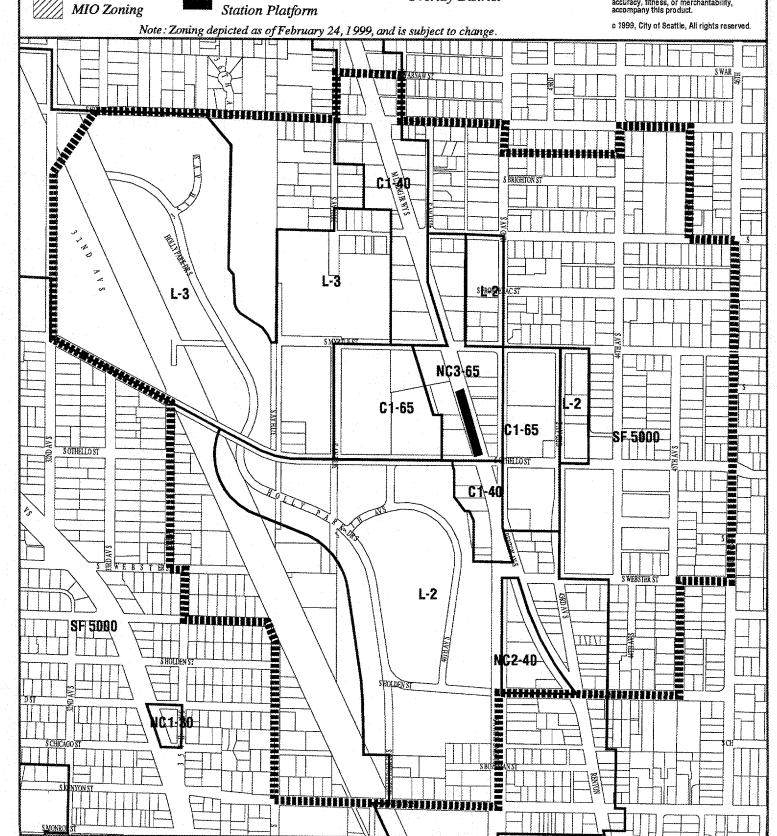


Scale: 1" = 560'

Zoning Boundary P1/P2 P1 or P2 Overlay

Station Area Interim Overlay District

Prepared by City of Seattle, DCLU, February 25, 1999



23.70.004 Exhibit 1C Graham Station

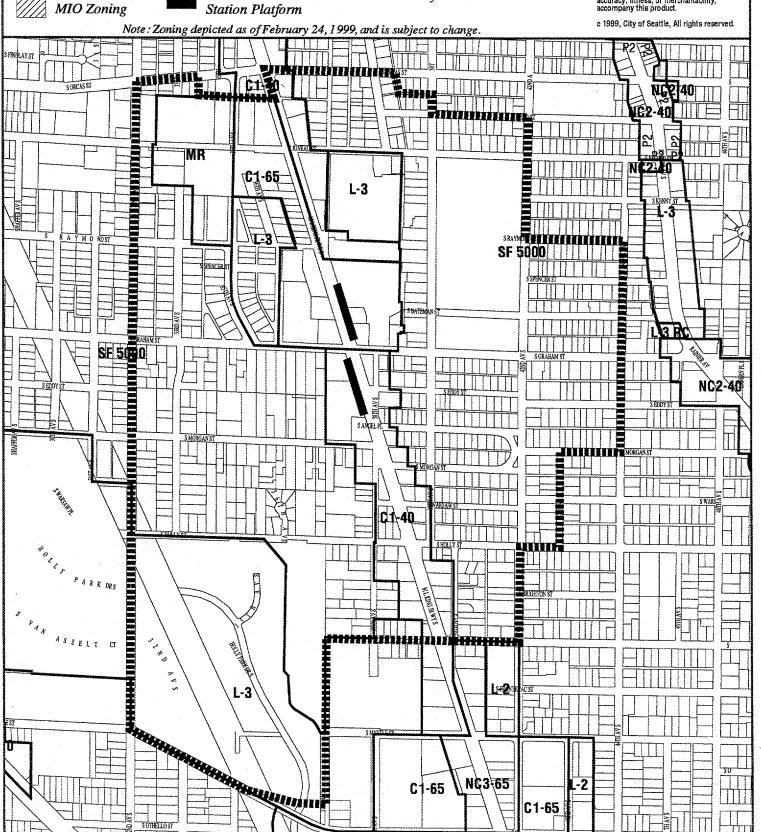


Scale: 1" = 654"

V Zoning Boundary P1/P2 P1 or P2 Overlay

Station Area Interim
Overlay District

Prepared by City of Seattle, DCLU, February 25, 1999



23.70.004 Exhibit 1D **Edmunds Station**

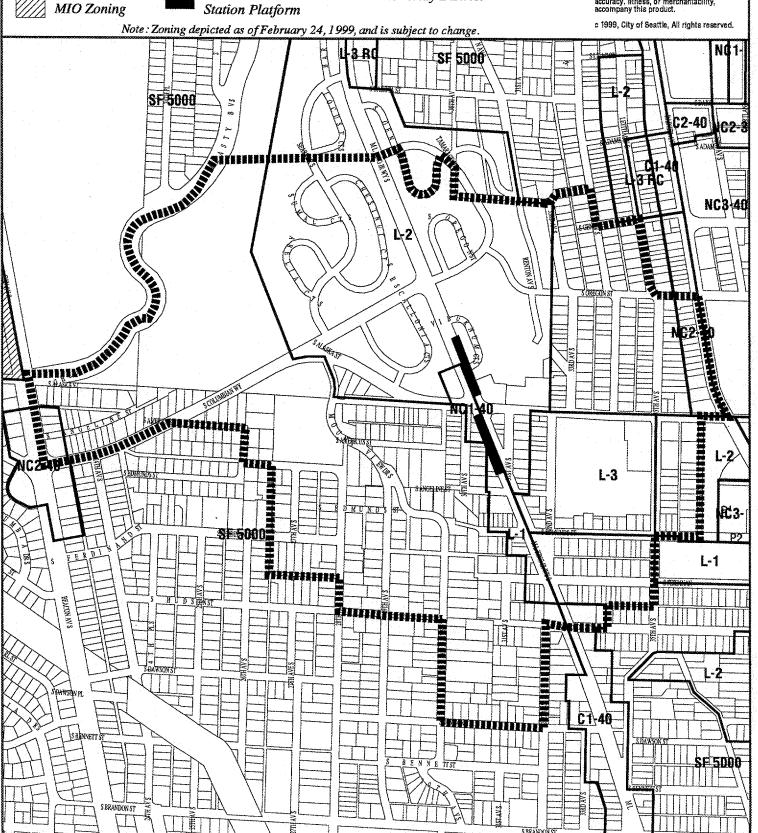


Scale: 1" = 606'

Zoning Boundary P1/P2 P1 or P2 Overlay

IIII Station Area Interim Overlay District

Prepared by City of Seattle, DCLU, February 25, 1999



23.70.004 Exhibit 1E McClellan Station



Scale: 1" = 570'

Zoning Boundary P1/P2 P1 or P2 Overlay

IIIII Station Area Interim Overlay District

Prepared by City of Seattle, DCLU, February 25, 1999

No warranties of any sort, including accuracy, fitness, or merchantability, accompany this product.

MIO Zoning Station Platform c 1999, City of Seattle, All rights reserved. Note: Zoning depicted as of February 24, 1999, and is subject to change C2-65 S WAITE ST C1-65 NC1-40 WINTEROP NC3-65 2 1 C2-65

23.70.004 Exhibit 1F **Beacon Hill Station**

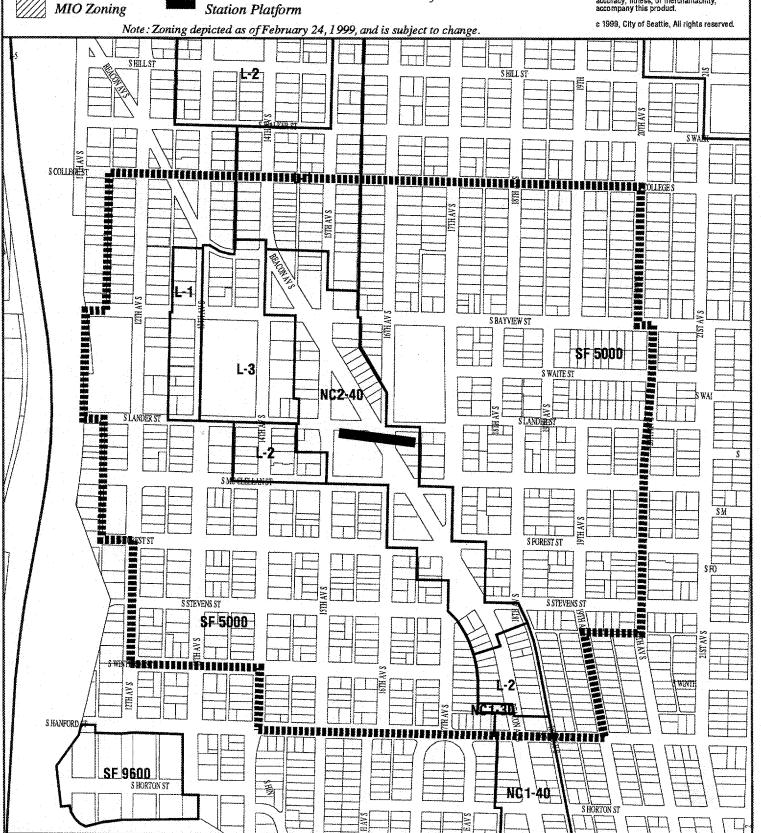


Scale: 1" = 500'

Zoning Boundary P1/P2 P1 or P2 Overlay

IIIII Station Area Interim Overlay District

Prepared by City of Seattle, DCLU, February 25, 1999



23.70.004 Exhibit 1G Royal Brougham Station

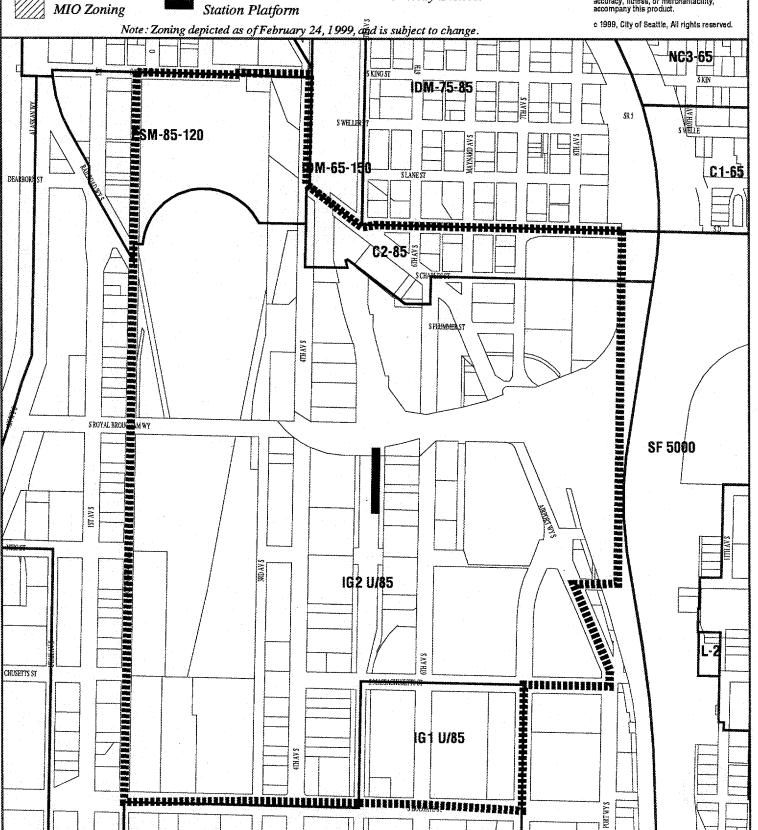


Scale: 1" = 584"

Zoning Boundary P1/P2 P1 or P2 Overlay

IIII Station Area Interim Overlay District

Prepared by City of Seattle, DCLU, February 25, 1999



23.70.004 Exhibit 1H First Hill Station

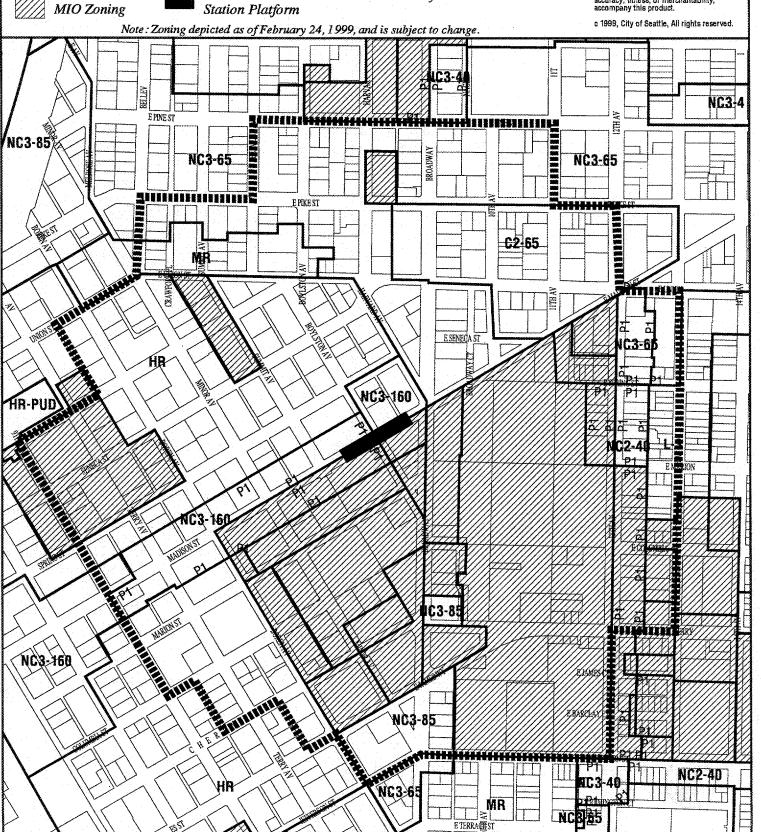


Scale: 1" = 500'

Zoning Boundary P1/P2 P1 or P2 Overlay

IIIIIII Station Area Interim Overlay District

Prepared by City of Seattle, DCLU, February 25, 1999



23.70.004 Exhibit 1I Capitol Hill Station

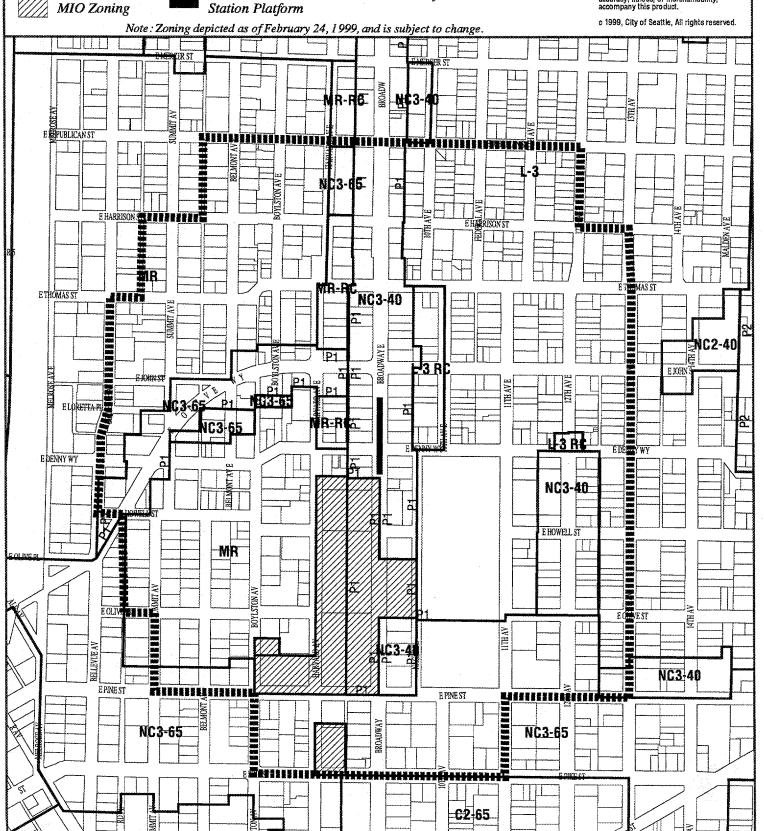


Scale: 1" = 500'

Zoning Boundary P1/P2 P1 or P2 Overlay

IIIII Station Area Interim Overlay District

Prepared by City of Seattle, DCLU, February 25, 1999



23.70.004 Exhibit 1J NE 45th Station

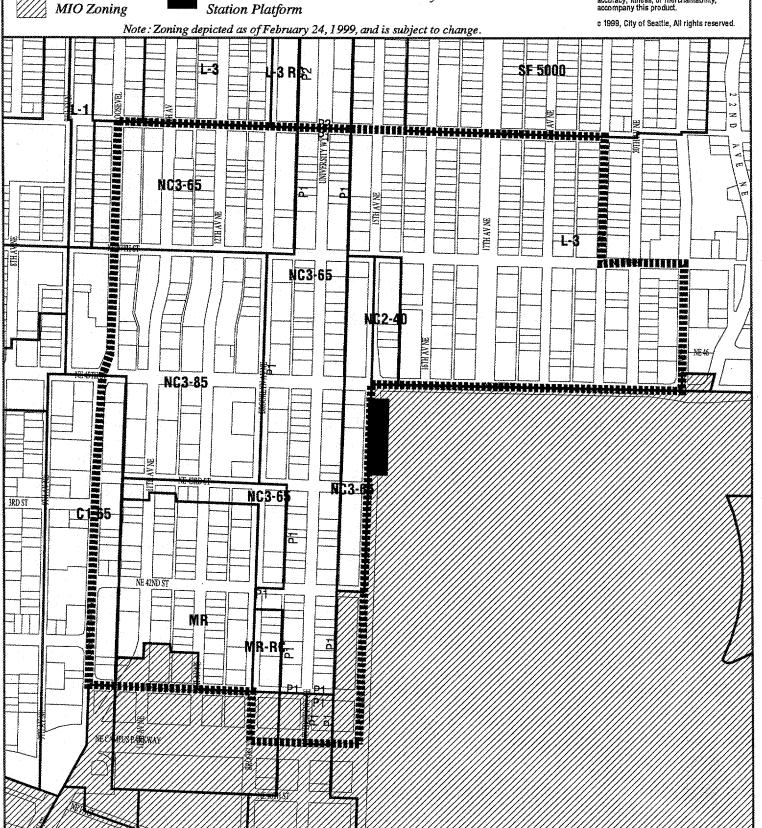


Scale: 1" = 500'

Zoning Boundary P1/P2 P1 or P2 Overlay

IIIII Station Area Interim Overlay District

Prepared by City of Seattle, DCLU, February 25, 1999



STATE OF WASHINGTON - KING COUNTY

103069 City of Seattle, City Clerk

---SS.

FULL ORDINAN No.

Affidavit of Publication

The undersigned, on oath states that he is an authorized representative of The Daily Journal of Commerce, a daily newspaper, which newspaper is a legal newspaper of general circulation and it is now and has been for more than six months prior to the date of publication hereinafter referred to, published in the English language continuously as a daily newspaper in Seattle, King County, Washington, and it is now and during all of said time was printed in an office maintained at the aforesaid place of publication of this newspaper. The Daily Journal of Commerce was on the 12th day of June, 1941, approved as a legal newspaper by the Superior Court of King County.

The notice in the exact form annexed, was published in regular issues of The Daily Journal of Commerce, which was regularly distributed to its subscribers during the below stated period. The annexed notice, a

CT:ORD 119394

was published on 03/11/99

The amount of the fee charged for the foregoing publication is argourt has been paid in full. the sum of \$

83/11/99 Subscribed and sworn to before me on

Notary Public for the State of Washington, residing in Seattle

SPONSORSHIP

THE ATTACHED DOCUMENT IS SPONSORED FOR FILING WITH THE CITY COUNCIL BY THE MEMBER(S) OF THE CITY COUNCIL WHOSE SIGNATURE(S) ARE SHOWN BELOW:

Les A	0 10.00 0	#		
Les 4				· .
			 	·
	The second secon			

FOR CITY COUNCIL PRESIDENT USE CIVLY

CO...MITTEE(S) REFERRED TO:

PRESIDENT'S SIGNATURE

NOTICE TO CREDITORS Estate of WILLARD R. WOOD City of Seattle

against both dent. OF _Date of filing

declarations in Section 1, the City Council finds that the provisions of SMC Section 2 against 1900.

nonprobate as should be waived for the adoption of this ordinance.

Section 5. This Ordinance expires March 1, 2000.

ORDINANCE 119394

AN ORDINANCE relating to land use and zoning, adding a Chapter 23.70, Station Area Interim Overlay District, to the Seattle Municipal Code, establishing interim regulations to prohibit uses incompatible with transit-oriented development and revising parking standards within approximately one-quarter mile of proposed Sound Transit light rail

WHEREAS, RCW 81.104 directs municipalities to regulate land uses in a manner which supports high capacity transportation systems; and

Inclu

-ielal

Sale

· B

1033

11.01 of '

Eli

' Cr

AG BENGARAGE

23

5.0

* , x

** *:

mall · Not

> WHEREAS, in November 1996, the voters of the three-county Sound Transit district approved Sound Move, the ten-year regional transit system plan, which includes a 23-mile new electric light rail line connecting SeaTac; Tukwila, and Seante; and

WHEREAS, Sound Transit is proceeding to implement the Sound Move plan, including the

WHEREAS, in April 1998, the City of Seattle and Sound Transit executed a Memorandum of Agreement for Intergovernmental Cooperation for the Central Light Rail Transit Project (the MOA), as authorized by Ordinance 118927; and

WHEREAS, under the terms of the MOA, the City is conducting station area planning for light

WHEREAS, the City Council adopted Resulution 29867 in December 1998, establishing goals and strategies to promote transit-oriented development in light rail station areas; and

WHEREAS, the City has given guidance to Sound Transit as to preferred light rail routes and station locations, and desired patterns for development around light rail stations, in previous legislation, including Resolution 29904 adopted on February 22, 1999; and

WHEREAS, on February 25, 1999, the Sound Transit Board of Directors identified the Locally Preferred Alternative (LPA) light rail alignment and station locations; and

WHEREAS, the City Council and Mayor want to ensure that station area planning proceeds in a rational and orderly manner for the stations identified in the LPA, and to avoid, to the extent possible, applicants acquiring vested rights to establish uses that are not compatible with the City's goals and strategies for station area planning. NOW THEREPORE

BE IT ORDAINED BY THE CITY OF SEATTLE AS FOLLOWS

Section 1. The City Council hereby makes the following legislative findings of fact and declarations

- 1. RCW \$1.104 directs the City to regulate land uses in a manner which supports high capacity transportation. Accordingly, the City has adopted general goals and strategies to achieve transit-oriented development near proposed light rail stations. The Sound Transit Board identified a locally preferred alternative for rail system alignment and station location on February 25, 1999
- 2. The City has also begun a specific, station area planning process to encourage transitoriented development. Development of detailed station area plans may include proposals to change the City's zoning to achieve transit-oriented development. The City has adopted a work plan for these measures,
- 3. If development occurs or is vested before station area plans and permanent zoning changes are completed, the purposes of RCW \$1.104 and the City's station area plans may be fliwaried. Accordingly it is necessary for the City to temporarily forcelose the vesting of rights to development which may be inconsistent with transit-oriented development.
- 4. The City has legal authority to establish interim measures pursuant to the authority granted by Article 11, Section 11 of the Washings $\frac{R_{\text{Satistation}},}{t_{\text{LS}}}$ the Growth Management Act, RCW 36,70A.390, and Matson v. Clark County, 79 Wn. App. 641 (1995).

Section 2. A new Chapter 23,70, Station Area Interior Overlay District, is hereby added

Section 6. This ordinance shall take effect and be in force thirty (30) days from after its approval by the Mayor, but if not approved and returned by the Mayor within t days after presentation, it shall take effect as provided by Municipal Code Section 1.06

PASSED by the City Council the 3th day of figure 1 1999, and sign me in open session in authentication of its passage this 3255 day of March

Approved by me this 3rd day of Merch

Filed by me this 3rd _day or _March

Date of official publication in Daily Journal of Commerce, Scattle, March 10, 19 3/10/1030

23.70.004 Exhibit 1A Henderson Station N Zaries Boundary 9197 Pf or P2 Geerlay

23.70.004 Exhibit 1B Othello Station

